

WHAT TO EXPECT

SERVICED CAMPSITES

\$15* adult; \$7.50 youth/child

Flush toilets, tap water, kitchen/cooking bench, hot showers, rubbish collection and road access for all types of vehicles. Laundry facilities, BBQs, fireplaces, cookers and picnic tables may be provided.

SCENIC CAMPSITES

\$10* adult: \$5 youth/child

Toilets, tap water supply and vehicle or boat access. Wood BBQs and fireplaces, cold showers, picnic tables, a cooking shelter and rubbish bins may be provided.

STANDARD CAMPSITES

\$6* adult; \$3 youth/child

Toilets (usually composting or pit), water supply (tap, stream, or lake) and vehicle or boat access. Wood BBQs and fireplaces, cold showers, picnic tables, a cooking shelter and rubbish bins may be provided.

Age categories for fees:

Adult: 18+ years; Youth/child: 5-17 years: Infants: 0-4 years no charge.

* Some pricing exceptions do apply-check the individual campsite listing to confirm.

BASIC, BACKCOUNTRY and **GREAT WALKS** campsites are not featured on this map. Visit doc.govt.nz/campsites or greatwalks.co.nz for more information.

BOOKING AND PAYING FEES



Some campsites need to be booked in advance, either online at booking.doc. govt.nz or at any DOC Visitor Centre. If a booking is required, it is noted on this map. Charges may apply when booking through a Visitor Centre. Check the website as over time, more campsites will able to be booked online.

Where bookings are not required, pay fees via the self-registration system at the campsite, or at a Visitor Centre.

Fees are generally charged per person,

per night, and reflect the level of facilities and services provided. Powered sites are \$3 extra per person.

PLANNING YOUR TRIP

NZMCA PASSES



New Zealand Motor Caravan Association (NZMCA) pass holders: check your pass for exemption dates or special conditions, and that your pass is valid at your intended destination.

FREEDOM CAMPING

Experience New Zealand by camping responsibly. If you do wish to freedom camp, ask at Visitor Centres to find out where local restrictions exist as instant \$200 fines now apply. For more information about freedom camping see doc.govt.nz/freedomcamping or camping.org.nz.

You could get a \$200 instant fine by:



- ▶ Freedom camping overnight where there is a no camping sign.
- ▶ Freedom camping overnight where there is a self-contained sign and you are not using an approved NZ Standard selfcontained vehicle.
- ▶ Depositing waste while freedom camping.

GRAVEL ROADS AND INSURANCE

If you are driving a rental vehicle, remember to check whether you are insured when driving on unsealed roads.

AT THE CAMPSITE

CAMPSITES AND DOGS

Dogs are not permitted at any Conservation Campsite unless the dogs permitted or dog on a leash symbol is present. With most campsites located in or near protected areas it is important that dogs are not taken into places where they may attack native wildlife.

BEWARE OF THIEVES

Remember to lock your vehicle and take your valuables with you.

PROTECT OUR WILDLIFE

Some of these campsites are in areas where native species are vulnerable to disease. You can prevent spreading disease by following some simple precautions, including cleaning gear before and after entering these areas. Look for notices at the campsites and local DOC Visitor Centres for details.

BETWEEN WATERWAYS

DIDYMO AND OTHER FRESHWATER PESTS

Didymo, also known as 'rock snot', is a exotic algathat invades waterways. This microscopic pest can be spread by a single drop of water. Even if you can't see it, you could be spreading it.

CHECK, CLEAN, DRY. Stop the spread of didymo

and other freshwater pests. A large number of Conservation Campsites are near rivers and lakes, so always remember to Check, Clean, Dry all footwear, bicycles, vehicles, fishing equipment and other items before entering, and when moving between, waterways. For more information and cleaning guidelines go to biosecurity.govt.nz/ didymo or doc.govt.nz/stopthespread.



- 1. Plan ahead and prepare
- 2. Travel and camp on durable surfaces
- 3. Dispose of waste properly
- 4. Leave what you find
- 5. Minimise the effects of fire
- 6. Respect wildlife and farm animals
- 7. Be considerate of others

SYMBOLS

State Highway = SH, Visitor Centre = VC, National Park = NP



Number of campsites





Number of powered sites

Water from tap



Café



Dump station



Water from stream



Petrol available



Hot shower



Wheelchair accessible

with assistance

at all times

Wheelchair accessible

Dogs permitted - keep

your dog under control





Campfires permitted



BBQ (wood or gas)



Dogs permitted on a



Cookers/electric stove

Information correct at the time of printing. Current information is available on the DOC website at doc.govt.nz. Feedback about this brochure is welcomed, please email recreation@doc.govt.nz.

Cover: Port Jackson campsite, Coromandel. Photo: Rob Suisted (naturespic.com) Editing and design: Publishing Team, DOC National Office Published by: Department of Conservation, Commercial Business Unit, PO Box 10420, Wellington, New Zealand | September 2013





Rarawa



✓ 65 Camp among trees behind the white sand beach; surfing and fishing—but take care as the beach may be dangerous.

E-N 1607538-6157437 **GETTING THERE:** 3 km north of Ngataki along SH1 turn into Rarawa Beach Road. ACCESS: 4 km of gravel.



Maitai Bay



✓ 110+ Camp on the outer Karikari Peninsula in sheltered and private campsites.

E-N 1637275-6145711 **GETTING THERE:** 25 km southeast of Kaitaia on SH10, turn into Inland Road at Karikari Peninsula and follow, then into Matai Bay Road. ACCESS: 2 km of gravel.



Puketi





20 Camp close to kauri trees and look out for kiwi and shorttailed bats. 18-bunk hut and two 3-bunk cabins are also available.

E-N 1668562-6098074 GETTING THERE: Turn off SH10 into Pungaere Road, 600 m north of Waipapa and follow signs to the camp. ACCESS: 16 km of gravel.



Puriri Bav



90 Overlooking the mouth of Whangaruru Harbour, with sheltered waters, walking, swimming and boating.

E-N 1723562-6085659 GETTING THERE: Turn off SH1 into Russell Road, 15 km north of Whangarei, After about 30 km (north of Ngaiotonga) turn into Whangaruru North Road. ACCESS: Sealed. BOOKING: Required December - March; can be booked online. NOTE: Vehicle access to campsite closed 1 May – 31 October.







✓ 130+ Camp in a beach-front setting with large pōhutukawa trees for shade.

E-N 1574155-6189320 GETTING THERE: Go past Hikurangi on SH1, turn off at Whananaki North Road and travel 27 km. Campsite is 4 km past Whananaki shop and school. ACCESS: Sealed. **BOOKING:** Can be booked online.



Uretiti



✓ 300+ Camp behind the sand dunes at Uretiti Beach and explore the nearby Waipu caves or walk the coastal track.

E-N 1731842-6022426 GETTING THERE: Signposted directly off SH1, approx 5 km north of Waipu. ACCESS: Sealed. BOOKING: Can be booked online.



Trounson Kauri Park

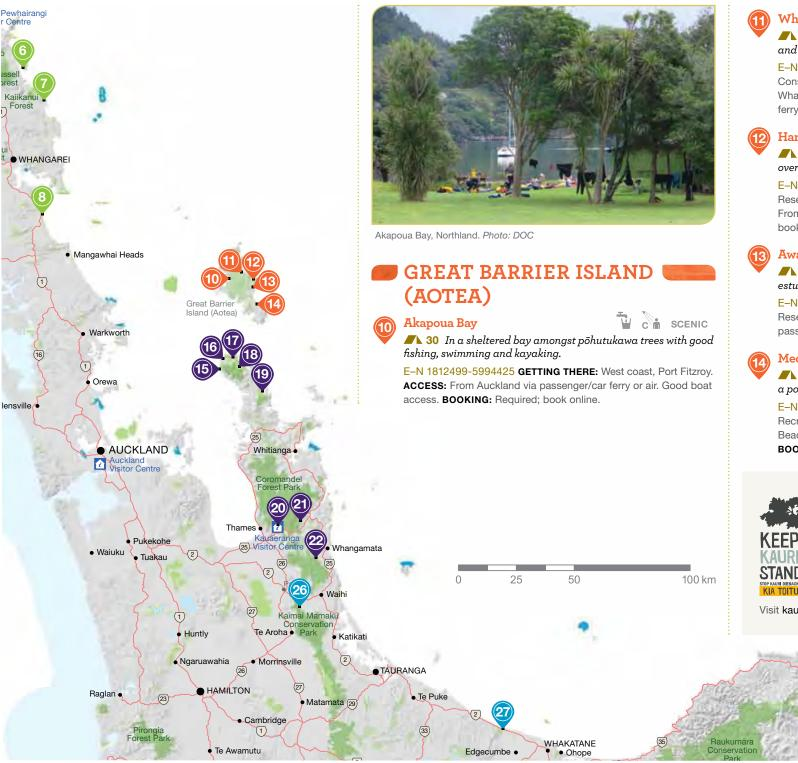






of the best examples of hardwood forest in New Zealand.

E-N 1658996-6046743 GETTING THERE: Turn off SH12 into Trounson Park Road, 40 km north of Dargaville, ACCESS: Sealed from south, gravel from north.



Whangapoua





▼ 75 Sheltered campsite on the edge of Whangapoua estuary and surf beach. Adjacent to Okiwi Airfield (seasonal service).

E-N 1817893-5997238 **GETTING THERE:** Whangapoua Conservation Area, north coast of the island, near Okiwi, on the Whangapoua estuary. ACCESS: From Auckland via passenger/car ferry or air. BOOKING: Required; book online.

Harataonga



SCENIC

M **60** Camp under mature trees between two streams overlooking Overton Beach with great views of Rakitu Island.

E-N 1823001-5994150 GETTING THERE: Harataonga Recreation Reserve, east coast via Port Fitzroy Road to Kaitoke. ACCESS: From Auckland via passenger/car ferry or air. **BOOKING:** Required; book online.

Awana Beach



60 Grassy campsites next to the child-friendly Awana estuary. Powerful surf break. Don't forget mosquito repellent.

E-N 1822809-5990750 GETTING THERE: Awana Recreation Reserve, east coast, Awana. ACCESS: From Auckland via car/ passenger ferry or air. BOOKING: Required; book online.

Medlands Beach



70 This sheltered campsite overlooks a tidal stream, and a popular surfing beach, with safe swimming in the estuary.

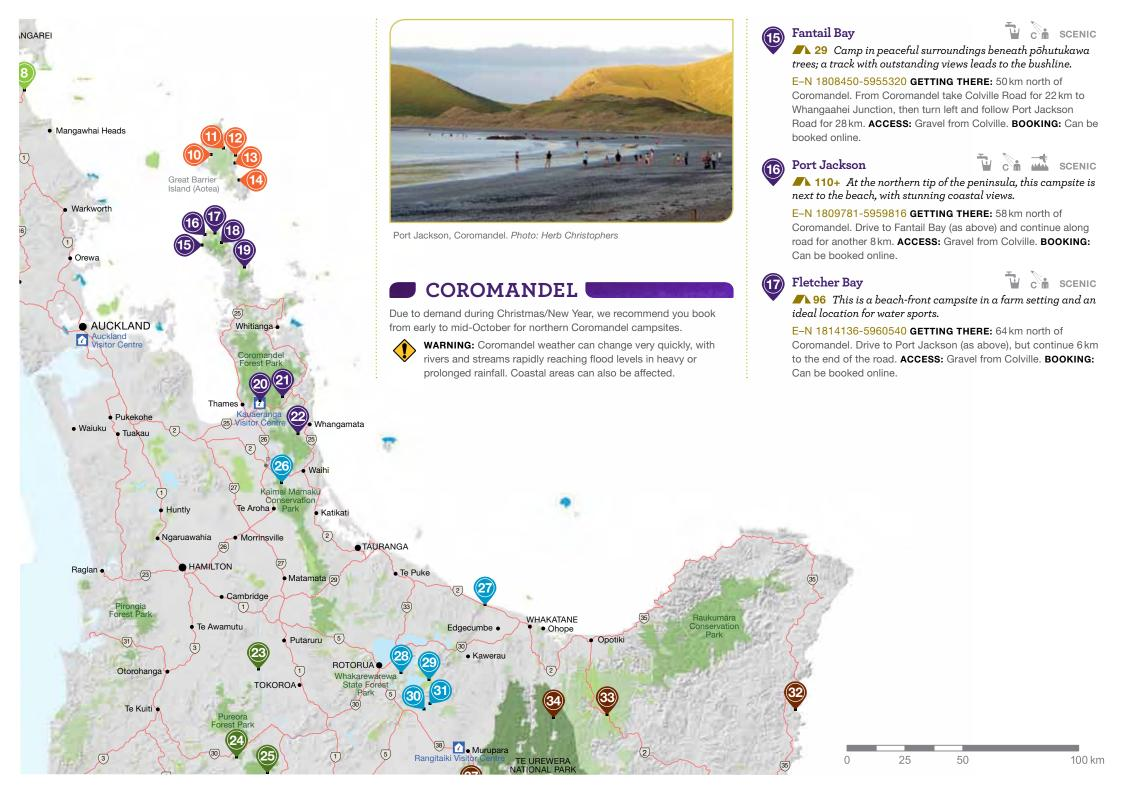
E-N 1604620-5470020 GETTING THERE: Oruawharo Creek Recreation Reserve, southeast coast, south end of Medlands Beach. ACCESS: From Auckland via passenger/car ferry or air. BOOKING: Required; book online.



KAURI DIEBACK

Kauri dieback is a disease that attacks and kills kauri trees. Some Conservation Campsites are located near kauri trees. To prevent the spread of kauri dieback, keep to the defined tracks, clean your footwear, tyres and other equipment before and after visiting kauri forest areas, and stay away from kauri tree roots.

Visit kauridieback.co.nz or call 0800 NZ KAURI (0800 695 2874).





Stony Bay, Coromandel. Photo: DOC



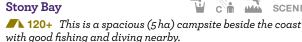
COROMANDEL CONT.











E-N 1816877-5956498 GETTING THERE: 55 km north of Coromandel, Take the Colville Road for 22 km to Whangaahei Junction, then turn right into Port Charles Road to Stony Bay Road and follow to end. ACCESS: Gravel from Colville. BOOKING: Can be booked online.



Waikawau Bay







✓ 350+

✓ 21 Next to a sweeping sandy beach; NZ dotterel and variable oystercatcher breed north of the campsite.

E-N 1826915-5945852 GETTING THERE: 42 km north of Coromandel. Take the Colville Road for 22 km to Whangaahei Junction, turn right into Port Charles Road, then right into Waikawau Beach Road and follow 5 km to camp. ACCESS: Gravel from Colville. **BOOKING:** Required December – March; book online.



KAUAERANGA VALLEY

The following eight campsites are beside the river in the Kauaeranga Valley.

GETTING THERE: Follow the Kauaeranga Valley Road from Thames for 14 km to the Visitor Centre. ACCESS: Gravel. NOTE: Please pay camp fees at Kauaeranga Visitor Centre.

Kahikatea







18 Campsite for self-contained campers only—no tents with 4 extra-large sites for buses.

E-N 1833438-5888353 **GETTING THERE:** 100 m before the Kauaeranga Visitor Centre. NOTE: Open from Labour weekend (Oct) until 30 April.

Shag Stream





15 This riverside campsite is an ideal base for exploring the valley.

E-N 1833665-5888280 **GETTING THERE:** 100 m before the Kauaeranga Visitor Centre. NOTE: Open from Labour weekend (Oct) until 30 April.

Hotoritori









■ 30 Mountain biking and horse tracks start at the campsite, which is adjacent to the river.

E-N 1834095-5890769 GETTING THERE: 3 km north of the Kauaeranga Visitor Centre.

Whangaiterenga







90 Camp near where the Whangaiterenga Stream and Kauaeranga River meet.

E-N 1835120-5892542 **GETTING THERE:** 5km north of the Kauaeranga Visitor Centre, 2km north of Hotoritori campsite. NOTE: Open from Labour weekend (Oct) until 30 April.

Booms Flat









✓ 45 Popular and spacious campsite with a historic walk nearby that passes through native bush.

E-N 1835612-5893058 GETTING THERE: 6km north of Kauaeranga Visitor Centre. Third campsite on left past the Visitor Centre. NOTE: Open from Labour weekend (Oct) until 30 April.

Catlevs







■ 30 Campsite is near the river with a short historic walk nearby.

E-N 1836122-5893347 GETTING THERE: 6.5 km north of Kauaeranga Visitor Centre, first camp on right past the Visitor Centre. NOTE: Open from Labour weekend (Oct) until 30 April.

Wainora





■ 30 Campsite is at the start of the Cookson Kauri Walk, a 2 hr 30 min return track with a view down to a large kauri tree.

E-N 1836197-5893822 GETTING THERE: 7km north of Kauaeranga Visitor Centre, fourth campsite on left past the Visitor Centre. NOTE: Open from Labour weekend (Oct) until 30 April.


Totara Flat





✓ 30 Camp alongside the river or higher up, and walk on a boardwalk through forest.

E-N 1836676-5893933 GETTING THERE: 7.5 km north of Visitor Centre, second campsite on right past the Visitor Centre.



Waikawau Bay, Coromandel. Photo: Herb Christophers

Trestle View





✓ 10 Camp at the end of the valley, close to the Billygoat Basin Track and Webb Creek Track up to the Pinnacles.

E-N 1837150-5894401 GETTING THERE: 9 km north of Kauaeranga Visitor Centre, last campsite past the Visitor Centre.



Broken Hills



✓ 45 Camp beside the Tairua River and explore the old gold mining area; swimming, canoeing and fishing nearby.

E-N 1843327-5889933 GETTING THERE: Turn off SH25 at Hikuai, opposite Pauanui turnoff. Follow Puketui Valley Road to end. ACCESS: Gravel.



Wentworth







▼ **75** Once a large gold mining settlement, now a remote but comfortable campsite near Wentworth Falls and mines.

E-N 1849966-5874024 GETTING THERE: Turn off SH25 7 km south of Whangamata into Wentworth Valley Road and follow to the end. ACCESS: 5 km gravel, small stream ford. BOOKING: Required December - March. Ph 07 865 7032. Prior approval from camp manager required for dogs.



Arohena, Waikato, Photo: DOC



WAIKATO



Arohena







■ 50 This campsite is on the western shores of Lake Arapuni on the Waikato River, perfect for fishing and water sports.

E-N 1832829-5772402 GETTING THERE: From Waipapa Road, turn into Puewhau Road, then Mangare Road, then Landing Road. Campsite is at the end of Landing Road beside the Waikato River. ACCESS: Last 1 km winding gravel. Tight corners for large motor homes.



Ngaherenga





✓ 16 Camp beside the towering podocarps that Pureora Forest is famous for. Look for kākā, kākāriki, robins and short-tailed bats in the trees around the campsite.

E-N 1823414-5734345 GETTING THERE: Barryville/ Maraeroa Roads, off SH30, 20 km east of Bennydale adjacent to Pureora Field Base. ACCESS: Gravel.



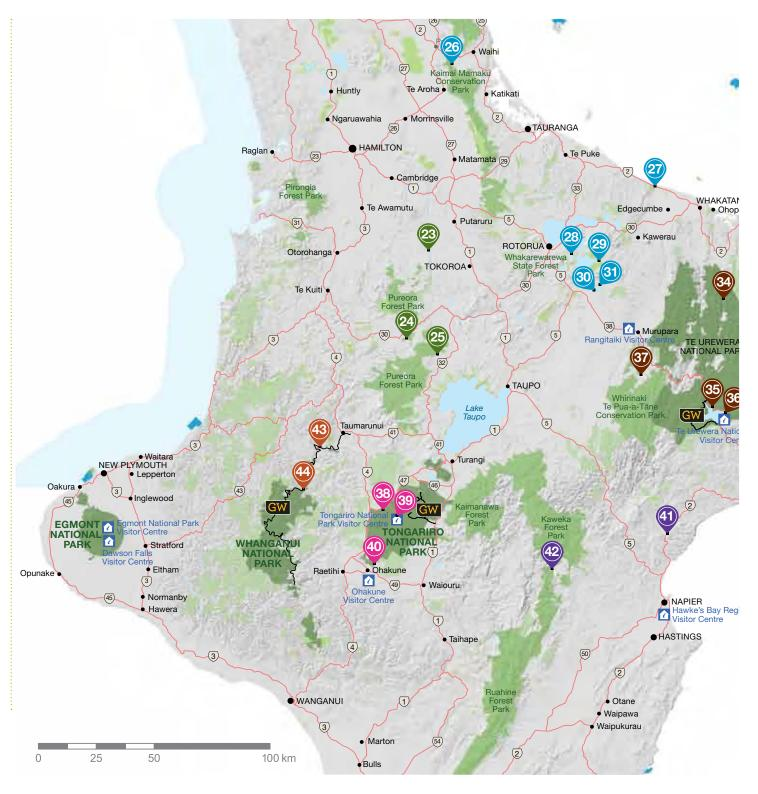
Kakaho





25 Enjoy a private holiday with easy to reach services. Walk through thick forest before climbing to a stunning lookout.

E-N 1836778-5727610 GETTING THERE: Follow Link Road from Pureora Field Base or Kakaho Road from SH32. ACCESS: Gravel.







Lake Okareka, Rotorua, Bay of Plenty. Photo: Nick Lambert





Dickey Flat



35 Campsite is located beside the Waitawheta River, known for its trout and some great swimming holes.

E-N 1843009-5852854 GETTING THERE: Via Waitawheta Road, Kennedy Road and Dickey Flat Road. ACCESS: Gravel.



Matata Campground



✓ 40 A coastal setting next to the Matata wildlife refuge, with excellent fishing and swimming in a family campsite.

E-N 1930738-5800119 GETTING THERE: Off Arawa Street in Matata township. Campground is 200 m across causeway. ACCESS: Gravel.



Lake Okareka



SCENIC

✓ 12 Scenic lakeside campsite 15 min from Rotorua; swim or fish in the lake.

E-N 1894510-5770866 GETTING THERE: Head east out of Rotorua on SH30 towards Whakatane for 1.7 km. Turn right into Tarawera Road then left into Okareka Loop Road. At Okareka, turn left into Miller Road. Campsite is on the right where the seal ends. ACCESS: Sealed. NOTE: Not suitable for vehicles longer than 6 m.



Lake Tarawera Outlet



✓ 100+ Camp alongside the lake in a large and attractive campsite where trout fishing and water sports are popular.

E-N 1906584-5767896 GETTING THERE: Via private forestry roads from Kawerau township or boat access. ACCESS: Permit required for vehicle access via Kawerau. NOTE: Permits for road access are available at kawerauonline.co.nz or at the Kawerau Information Centre, ph 073236300.



Rerewhakaaitu-Brett Road



✓ \ \ 30 Camp on the shores of Lake Rerewhakaaitu; water birds, good fishing, swimming and walking nearby.

E-N 1904399-5755182 **GETTING THERE:** Off SH38, turn into Rerewhakaaitu Rd and follow for 2.7 km. Turn into Brett Road and follow 4.5 km to camp entrance (on right). ACCESS: Sealed.

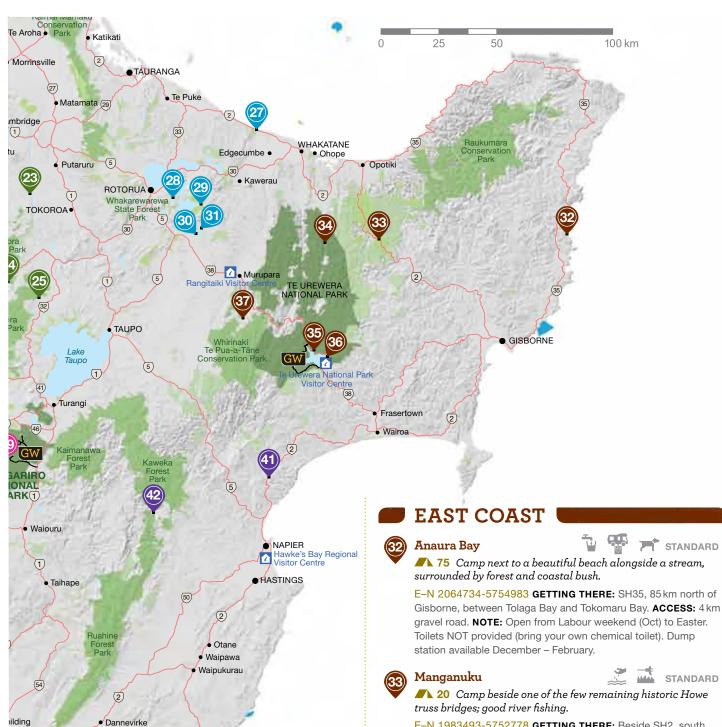


Rerewhakaaitu—Ash Pit Road The STANDARD



✓ 100+ Camp on the shores of Lake Rerewhakaaitu; water birds, good fishing, swimming and walking nearby.

E-N 1906898-5757487 GETTING THERE: Off SH38, turn into Rerewhakaaitu Road and follow for 2.7 km. Turn left into Brett Road and follow to end. Turn right into Ash Pit Road and follow 1.7 km to camp entrance (on right). ACCESS: 2 km of gravel.



Ashhurst

RSTON

3 • Woodville



Anaura Bay, East Coast. Photo: DOC



Omahuru (Ogilvies)





✓ 40 Camp, swim, fish, or relax beside the river. Walk through the park—take your binoculars for birdwatching.

E-N 1960363-5751447 **GETTING THERE:** 18 km from SH2, south of Opotiki and approx 4km south of Wairata, Waioeka Gorge. ACCESS: Gravel.



Mokau Landing







✓ 40 Large grassy site between native rainforest and the lake, 1.5 km from Mokau Falls.

E-N 1955532-5704909 GETTING THERE: Drive west around the lake for approx 10 km from SH38 at Aniwaniwa. ACCESS: Gravel, narrow and winding.



Waikaremoana **Holiday Park**









40 40 Camp next to the lake and visit the 1000-year old rātā tree, Aniwaniwa and Papakorito Falls, and Te Urewera National Park Visitor Centre. Chalets and cabins available.

E-N 1961217-5702186 GETTING THERE: Lake Waikaremoana, adjacent to SH38, in Opourau, Home Bay. ACCESS: 57 km from Wairoa on SH38; narrow with some gravel sections. Allow about 1 hr drive from Wairoa. Travelling from Rotorua, after Murupara allow about a 2 hr drive on narrow winding gravel roads, with some spectacular views. BOOKING: Required; ph 06 837 3826.



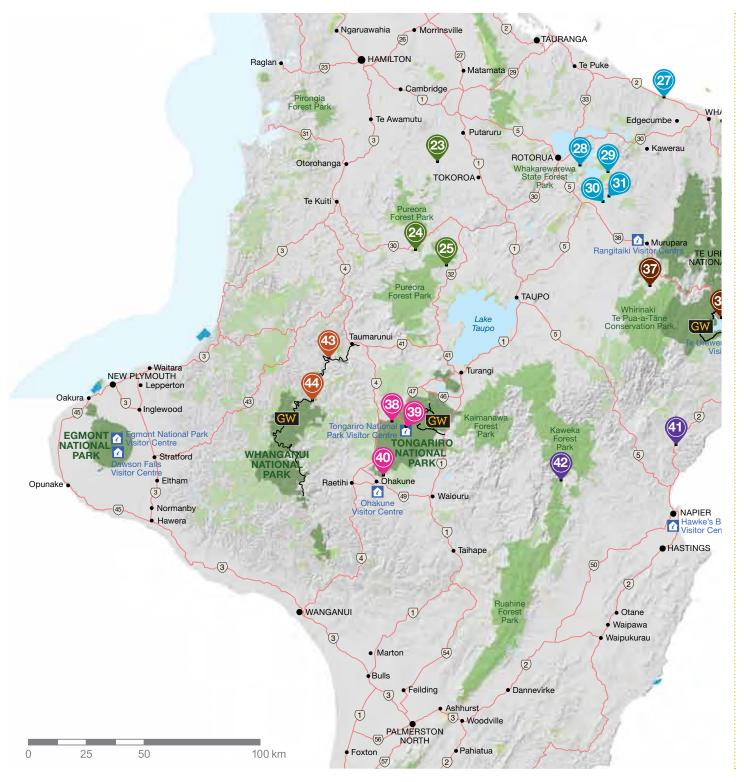
Mangamate



✓ 12 Easily accessible campsite next to the Whirinaki River; with rimu and tōtara trees in the nearby forest.

E-N 1924759-5718770 GETTING THERE: Follow Te Whaiti Road (formerly SH38) from Murupara for 19 km to Minginui Road. The turn off to camp is 5 km on right. ACCESS: 1 km gravel off Minginui Road. NOTE: There are some wheelchair facilities.

E-N 1983493-5752778 GETTING THERE: Beside SH2, south of Opotiki and approx 4 km south of Wairata, Waioeka Gorge. ACCESS: Sealed.





Mangawhero, Tongariro National Park, Central North Island. Photo: DOC

CENTRAL NORTH ISLAND



WARNING: Make sure you're well prepared as alpine weather changes quickly. Check in at the Tongariro National Park Visitor Centre before heading out into the alpine environment.





21 Ski, hunt and mountain bike in Tongariro Forest from this peaceful campsite on the edge of the Tongariro National Park.

E-N 1813334-5660336 GETTING THERE: Off SH47, 6 km east of National Park village. ACCESS: Gravel.



Whakapapa Holiday Park







✓ 8 ↓ 44 Camp in a mountain beech forest, beside a stream, a perfect base for exploring; in winter, skiing is 6 km away. A 32-bed lodge and 6 cabins are also available.

E-N 1819338-5657839 GETTING THERE: Whakapapa Village opposite Visitor Centre, 6.4 km along SH48, off SH47. ACCESS: Sealed. BOOKING: Required; ph 078923897, email whakapapaholpark@xtra.co.nz or visit www.whakapapa.net.nz. FEES: Non-powered and powered: \$19 adult or \$11 child.

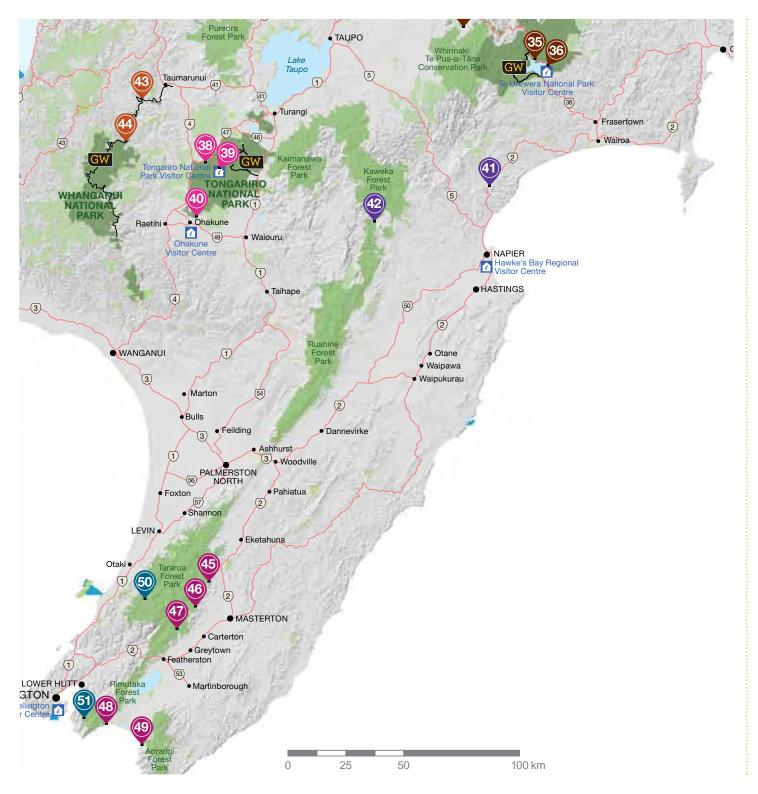


Mangawhero



*■***12** Camp in the forest on the flanks of Mt Ruapehu; a good base for exploring the Tongariro National Park.

E-N 1809547-5637025 GETTING THERE: Ohakune Mountain Road, 2km from Ohakune. ACCESS: Some gravel.





Lake Tutira, Hawke's Bay. Photo: DOC





Lake Tutira



✓ 30 Camp at the southern end of this freshwater lake and walk to Table Mountain Trig for views over Hawke's Bay.

E-N 1936025-5650108 GETTING THERE: Off SH2 at Tutira, 50 min north of Napier. ACCESS: Sealed. NOTE: The lake may be subject to toxic algal blooms. Do not enter the water if signs advise not to.

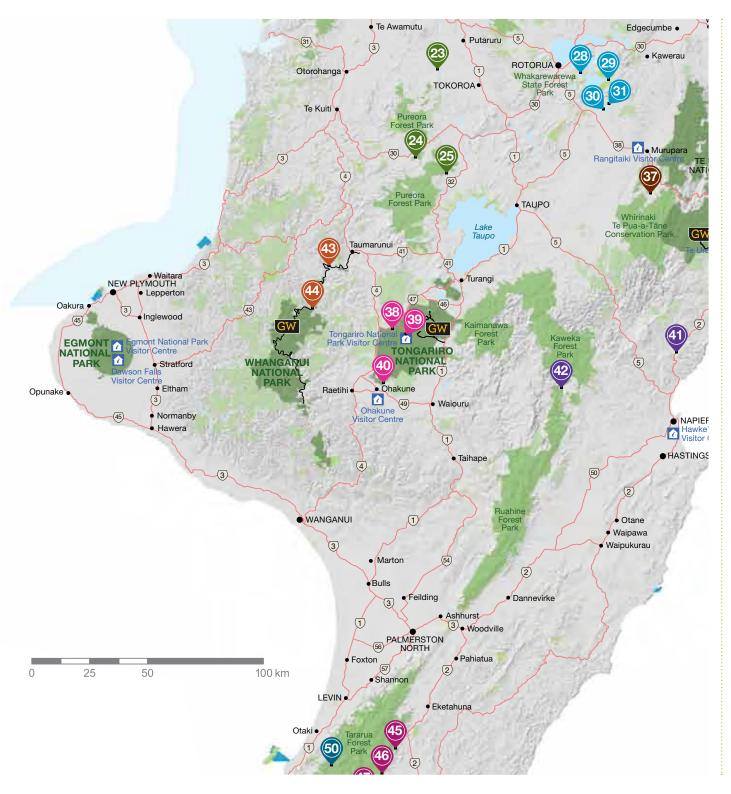


Kuripapango



▶ 50 Camp at the edge of the park and raft down the Ngaruroro River or have a go at fishing.

E-N 1886289-5634867 GETTING THERE: Beside Napier-Taihape Road (sealed) at Kuripapango. ACCESS: 1 km gravel road off main road towards river.





Whakahoro, Whanganui National Park. Photo: DOC

MANAWATU/WHANGANUI







→ 36 Camp in a remote setting—one of three road access points to the Whanganui Journey Great Walk—and listen for kererū, tūī and fantail, and brown kiwi at night.

E-N 1786004-5687522 GETTING THERE: Whanganui River Road, on SH43, 21 km from Taumarunui. ACCESS: Road or by river. BOOKING: Required 1 Oct – 30 April; can be booked online.



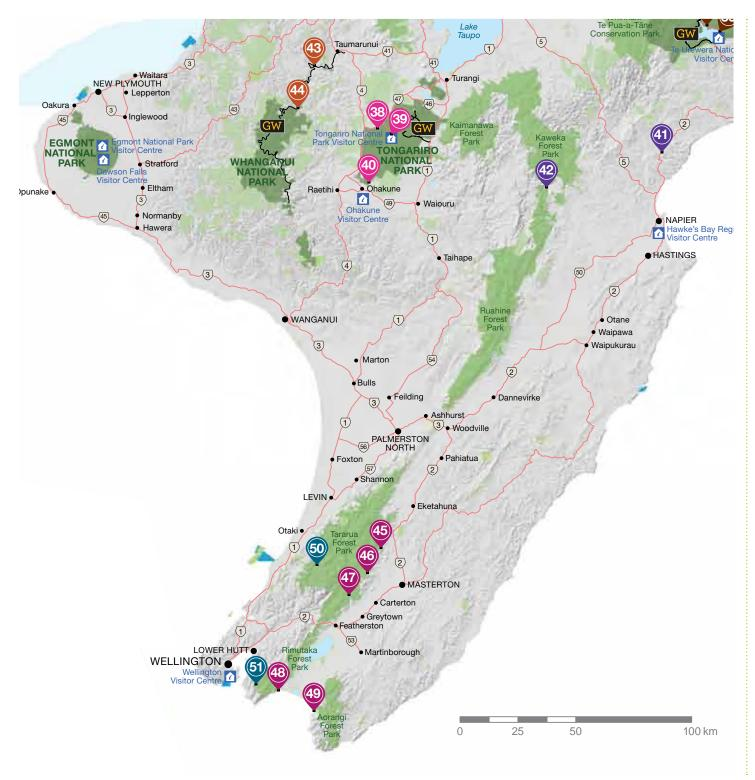
Whakahoro



36 A large, flat, grassy site beside the river; a good starting or mid-point stop on the Whanganui Journey Great Walk.

E-N 1778918-5669213 GETTING THERE: 44 km west of Owhango, off SH4 at the end of Oio Road. ACCESS: Road or by river.

BOOKING: Required 1 Oct – 30 April; can be booked online.





Corner Creek, Wairarapa. Photo: Craig Harrison

WAIRARAPA



Kiriwhakapapa



■ 30 This is a lovely family campsite beside a creek, with an old logging and exotic (redwood) forestry trial area nearby.

E-N 1814686-5479284 GETTING THERE: Turn off SH215 km north of Masterton into Kiriwhakapapa Road, and follow 7 km to road end. ACCESS: 5 km gravel.



Holdsworth



✓ 150+ Enjoy walks, fishing and swimming near the campsite at the eastern park entrance beneath the Tararua Ranges. Holdsworth Lodge (sleeps 28) also available.

E-N 1808984-5468482 GETTING THERE: 2 km south of Masterton, turn off SH2 at signpost to Mt Holdsworth, Norfolk Road. Drive along road into Mount Holdsworth Road. Campsite 15 km from SH turnoff. ACCESS: Sealed.



Waiohine Gorge



√ 50 This secluded campsite is at the head of two spectacular gorges above the Waiohine River.

E-N 1800980-5458936 GETTING THERE: From Carterton, drive through Matarawa. Follow Moffats Road, Joseph Road then Waiohine Gorge Road to end. 18 km northwest of Greytown.

ACCESS: Gravel road and stream ford.



Corner Creek





✓ 12 Camp is a 5 min walk from Palliser Bay; go fishing, surfing, walking, hunting and mountain biking.

E-N 1770503-5417757 GETTING THERE: 38 km south of Featherston, along Western Lake Rd to Wharekauhau Road. ACCESS: Gravel road last 5 km, two stream fords. Campsite access only from the eastern side of the Rimutaka Range.

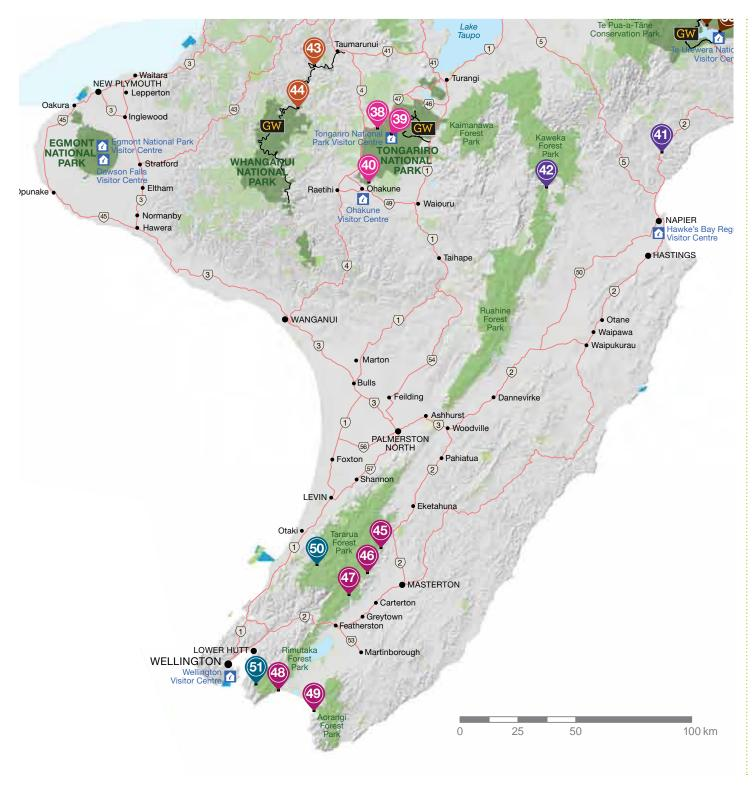


Putangirua Pinnacles



50 Sited beside the Putangirua Stream; walk to the impressive Putangirua Pinnacles or drive to the seal colony.

E-N 1785772-5408882 GETTING THERE: Halfway between Cape Palliser and Lake Ferry. 58 km south via Martinborough and Lake Ferry Road. ACCESS: Sealed. NOTE: Water not always available, please take your own supply.





Catchpool, Wellington. Photo: DOC





Otaki Forks



150+ Open river terraces and regenerating bush surround the campsite, reflecting the history of the area.

E-N 1787182-5471884 GETTING THERE: 1 km south of Otaki, turn into Otaki Gorge Road. Campsite is 19 km east of Otaki township. ACCESS: Gravel and narrow, with one stream ford.



Catchpool







150+ Camp beside Catchpool Stream close to walks in the Orongorongo Valley.

E-N 1760876-5420387 GETTING THERE: Follow the Coast Rd south of Wainuiomata for 10 km to Rimutaka Forest Park entrance. Campsite is 2.5 km past entrance. ACCESS: Stream ford and some gravel. NOTE: Gates open summer 8am – 8pm; winter 8am – 6pm.